		Yankton	County
Age	enda	6:00 PM, Tuesday, Sep	mission Chamber vernment Center W BEGINNING
Meeti	ng chaired by:	Joe Healy, Co-Chair	
01	Call to order:	6:00 PM PLEDGE OF ALLEGIANCE	
02	Roll Call:	Wanda Howey-Fox Don Kettering	
		Dan Klimisch Cheri LoestJoseph Healy	
		AGENDA ITEMS	
No.	Time	Item Description	Presenter
03	6:00 PM	Abstain Financial Conflict of Interest (SDCL 6-1-17) Non-Financial Interest-Must State Reason for Abstaining	Commissioner Healy
04		Approval of Agenda	
	6:05 PM	Public comment is a time for persons to address this body on any subject. No action may be taken on a matter raised under this item of the agenda until the matter itself has been specifically included on an agenda as an item upon which action will be taken. Each person has up to three minutes to speak. There shall be no personal attacks against the members of this body, county staff, individual, or organizations. The Chair has the authority to enforce this policy. Failure to adhere to these rules may result in forfeiture of the remaining speaking time.	Public Comment
05	6:10 PM	Ambulance Bid	Steve Hawkins
06	6:15 PM	Approve 2022 Annual Budget	Auditor
07	6:20 PM	Purple Heart Presentation	Cody Mangold
08	6:25 PM	Approve 5-Year Plan Transfer Designated to Highway Budget	Mike Sedlacek

09	6:30 PM	Second Reading of Ordinance #21-ZN-06 for Medical Cannabis Establishments	Gary Vetter
		Board of Adjustment	
10	6:35 PM	Curtis Olivier- Modify Conditional Use Permit & Oversized Accessory Structure	Gary Vetter
		Regular Session	
11	6:40 PM	First Reading of Medical Cannabis Licensing Ordinance #21-ZN-07	Gary Vetter
12	6:45 PM	Lot 6 of Lake Forest Estates- Plat Sayler Tract 1- Replat	Gary Vetter
13	6:50 PM	Appoint New Planning Commissioner	Gary Vetter
14	6:55 PM	SD Region 6 Mutual Aid Agreement 2021	Paul Scherschligt
15	7:00 PM	West Yankton Sanitary District Study Update	Dennis Rebelein, Gregg Jorgenson,
			Cullen Kohles
16	7:10 PM	Claims	Auditor
		Auditor/Treasurer Report, Pooled Cash Report	
17	7:15 PM	Approval of September 7, 2021, September 10, 2021 and September 15, 2021 Meeting Minutes	Commissioners
18	7:20 PM	Mileage and Meal Rates for Yankton County	Dan Klimisch
19	7:25 PM	Public Comments	
20	7:30 PM	Commissioner Updates	
21	7:35 PM	Executive Session/Poor Relief Issues Pursuant to SDCL 1-25-2 & 28-13 and 28-13-1.3	State's Attorney
		Executive Session/Litigation Pursuant to SDCL 1-25-2(3)	
		Executive Session/Personnel Issue Pursuant to SDCL 1-25-2(1)	
		Items for Next Meeting	



MEMO

- To: Yankton County Commission
- From: Steve Hawkins, EMS Administrator
- Date: September 21, 2021
- Re: Ambulance Bid

Bid for a 2022 Ambulance:

After speaking to various ambulance vendors it has become apparent that truck chassis are becoming difficult to purchase due to the shortage of the "chip" and other manufacturing issues. The longer we wait to order a chassis the longer we will have to wait for a replacement ambulance.

Yankton County has \$120,000 currently budgeted to replace 2014 chassis and remount the ambulance box onto the new chassis in 2022 budget year. My recommendation would be to move forward now with the bid process to secure a chassis. We would be responsible for a down payment for the ambulance this year with the balance due when we take possession of the ambulance sometime in mid to late 2022.

Yankton County EMS (Ambulance)

LEGAL PUBLICATION

Request for Bid Proposal

Ambulance Remount and Recondition

Notice:

Yankton County Emergency Medical Services (EMS) calls for proposals to furnish and provide all labor, materials and equipment necessary to refurbish and recondition, a provided ambulance module onto a new 2022 Chevrolet K3500 Chassis per supplied chassis reference attached in accordance to the general terms, conditions and specifications outlined in the proposal.

Specifications are available at Yankton County Auditor Office, (605) 260-4400 ext. #0 or 321 W. 3rd St. Suite 100, Yankton SD, 57078.

The Bids, plainly marked "Sealed Ambulance Bid" will be received by the Yankton County Board of Commissioners at:

IN PERSON or US POSTAL SERVICE Yankton County Auditor Ambulance Bid 321 W. 3rd St. Suite 100 Yankton, SD 57078

The Yankton County Board of Commissioners, who is the awarding authority, reserves the right to accept or reject any or all bids, in total or in part, as they deem in the best and most advantageous bid to the county.

Yankton County Board of Commissioner - Chairman

Cheri Loest, Chairman

			Go	vernmental Fund	5							
	General Fund	County Road and Bridge Fund	Emergency E911 Fund	Emergecy Management Fund	Domestic Abuse Fund	Government Buildings Fund	Historical Preservation Fund	24/7 Fund	M & PR Fund	Debt Service Safety Center Fund	Napa Junction Fund	Jail Junction Fund
100 General Government												
110 Legislative												
111 Board of County Commissioners	192,099											
112 Contingency	400,000											
120 Elections	86,310											
130 Judicial System	492,000											
140 Financial Administration						-						
141 Auditor	284,208											
142 Treasurer	326,255					-						
143 Finance Office	106,000											
149 Other												
150 Legal Services												
151 States Attorney	627,215											
152 Public Defender												
153 Court Appointed Attorney												
154 Abused and Neglected												
Child Defense												
159 CLERP	38,600											
160 Other												
161 General Government Building	193,958					60,000						
162 Director of Equalization	491,600											
163 Register of Deeds	238,487								8,000			
164 Judgments												
165 Veterans' Service Officer	56,271											
166 Predatory Animal (GFP)	2,800											
167 Disability Coordinator												
168 Self Insurance Plan									·			
169 Satety Center Building	381,680								·			
170 Geographic Information System												
171 Information Technology									·			
172 Human Resources												
TOTAL GENERAL GOVERNMENT	3,917,483	0	C	0 0	(0 60,000	0	0	8,000	0	0	0

			Gov	vernmental Fund	S							
	General Fund	County Road and Bridge Fund	Emergency E911 Fund	Emergecy Management Fund	Domestic Abuse Fund	Government Buildings Fund	Historical Preservation Fund	24/7 Fund	M & PR Fund	Debt Service Safety Center Fund	Napa Junction Fund	Jail Junction Fund
200 Public Safety 210 Law Enforcement 211 Sheriff	1,446,567											40,000
212 County Jail	1,864,125							74,330				
213 Coroner	43,900											
214 County-Wide Law Enforcement 215 Juvenile Detention 219 Other Law Enforcement	180,795			·								
220 Protective & Emergency Services 221 Fire Protection				292,056								
222 Emergency & Disaster Services 223 Flood Control				292,056								
225 Communications Center (911)			205,228	0								
226 Yankton Search & Rescue	34,430											
TOTAL PUBLIC SAFETY	3,569,817	0	205,228	292,056	0	0 0	0	74,330	0	0	0	40,000
300 Public Works 310 Highways & Bridges 311 Highways, Roads, & Bridges		6,292,146										
320 Sanitation 321 Sewers 322 Solid Wastes				·		<u>.</u>						
330 Transportation	· · · · · · · · · · · · · · · · · · ·											
331 Airport	5,000											
332 Railroad				· ·								
333 Other Transportation												
340 Water System 390 Other Public Works												
TOTAL PUBLIC WORKS	5,000	6,292,146	0	0	() 0	0	0	0	0	0	0

			Go	vernmental Funds	5							
	General Fund	County Road and Bridge Fund	Emergency E911 Fund	Emergecy Management Fund	Domestic Abuse Fund	Government Buildings Fund	Historical Preservation Fund	24/7 Fund	M & PR Fund	Debt Service Safety Center Fund	Napa Junction Fund	Jail Junction Fund
400 Health & Welfare												
410 Economic Assistance												
411 Support of Poor	104,900											
412 Public Welfare	10,000											
413 LIEAP												
415 Contact	25,000											
419 Catastrophic	2,000											
420 Health Assistance												
421 County Nurse	57,816											
422 Health Services												
423 Hospital												
424 Ambulance	1,300,451											
425 Board of Health												
426 WIC	19,795											
429 Other	·											
430 Social Services												
431 Day Care Centers												
432 Child Support Enforcement						·				·		
433 Care of Aged						·				·		
434 Domestic Abuse						·				·		
439 Other												
440 Mental Health Services						·				·		
441 Mentally III	90,000					·				·		
442 Developmentally Disabled						·				·		
443 Drug Abuse					10,000	·						
444 Mental Health Centers	110,919				,	·						
445 Mental Ilness Board	100,000					·						
449 Other						·	·					
TOTAL HEALTH & WELFARE	1,820,881	0	C	0	10,000	0	0	0	0	0	0	(

			Go	vernmental Fund	s							
-	General Fund	County Road and Bridge Fund	Emergency E911 Fund	Emergecy Management Fund	Domestic Abuse Fund	Government Buildings Fund	Historical Preservation Fund	24/7 Fund	M & PR Fund	Debt Service Safety Center Fund	Napa Junction Fund	Jail Junction Fund
500 Culture & Recreation												
510 Culture												
511 Public Library	15,000											
512 Historical Museum												
513 County Monuments												
514 Historical Sites	12,000						118,880					
515 Memorial Day Expense												
516 Arts												
519 Other												
520 Recreation												
521 Recreation Program												
522 Parks										·		
523 Exhibition Building O & M										·		
524 County Fair												·
525 Senior Citizens	31,862											·
529 Other	· · · ·											·
=										·		
TOTAL CULTURAL & RECREATION	58,862	0	0	0	0	0	118,880	0	0	0	0	0
600 Conservation of Natural Resources												
610 Soil Conservation												
611 County Extension	179,700											
612 Soil Conservation Districts	51,568											
613 Rodent Control												
614 Predator Control Districts												
615 Weed Control	116,754											
616 Grasshopper & Pest Control												
619 Other												
620 Water Conservation												
621 Geological Survey												
622 Weather Modification												
623 Water Conservation Districts												
624 Drainage Commission	1,000											
629 Other												
TOTAL CONSERVATION OF NATURAL RESC	349,022	0	0	0	0	0	0	0	0	0	0	0

			Go	vernmental Fund	S							
-	General Fund	County Road and Bridge Fund	Emergency E911 Fund	Emergecy Management Fund	Domestic Abuse Fund	Government Buildings Fund	Historical Preservation Fund	24/7 Fund	M & PR Fund	Debt Service Safety Center Fund	Napa Junction Fund	Jail Junction Fund
700 Urban & Economic Development 710 Urban Development 711 Planning & Zoning	245,499											
712 Urban & Rural Development 719 Other												
720 Economic Development 721 Tourism, Ind. & Rec. Development 729 Other	25,000											
TOTAL URBAN & ECONOMIC DEVELOPMEN	270,499	0	0	0	0	0	0	0	0	0	0	0
750 INTERGOVERNMENTAL EXPENDITURES												
800 DEBT SERVICE										621,000	490,000	
850 Payments to Local Education Agencies												
890 Capital Outlay												
900 Other Uses 910 Other Financing Uses												
911 Transfers Out 912 Payments to Refunded Debt Escrow	4,046,822			· ·								
913 Special Items 914 Extraordinary Items												
915 Discount on Bonds Issued												
TOTAL OTHER USES	4,046,822	0	0	0	0	0	0	0	0	0	0	0
TOTAL EXPENDITURE APPROPRIATIONS	14,038,386	6,292,146	205,228	292,056	10,000	60,000	118,880	74,330	8,000	621,000	490,000	40,000
Capital Outlay Accumulations (SDCL 7-21-51)	20,000	363,000		25,000								
TOTAL APPROPRIATIONS	14,058,386	6,655,146	205,228	317,056	10,000	60,000	118,880	74,330	8,000	621,000	490,000	40,000



COMMISSIONER MEETING AGENDA REQUEST 321 W 3rd, Suite 100, Yankton, SD 57078 E-Mail: <u>patty@co.yankton.sd.us</u> or <u>valli@co.yankton.sd.us</u>

6:20pm

Submission Deadline: 3:00pm on the Wednesday before scheduled meeting

Date Request Submitted D9/08/2021
Request is for Commission Meeting Dated <u>19/21/2021</u>
Name: Cody Mangold
Address: 321 W. 3rd Yankton
Phone: 605-260-41420
E-Mail Address: YC-CUSDQ Co. Yankton. Sd. U.S
Topic to be Addressed and Length of Presentation: Presentation for Purple Heart
County 10min.
Specific Purpose for the Request (Please Also Attach Support Documents):
Presentation of signs to County & Read Purple Heart
County Proclemation
Person(s) Making Presentation to the Board: Cody Mangold CV50,
Military Brder of Purple Heart
Audio/Visual Equipment Needed:
For Office Use:
Approved Denied Reason(s):
Signature:
Date:

Yankton County

5-Year Highway and Bridge Improvement Plan

2022-2026

CERTIFICATION FORM

Certification: As approved this _____ day of _____, 2021 Yankton County Commission

Ву: _____

County Commission Chairperson

Attest:

County Auditor or Clerk

County Contact Pe	rson: Mike	Sedlacek
Phone Number:		
Email Address:	mikes Q co	· yankton, sd. us

 Received by SDDOT on _____

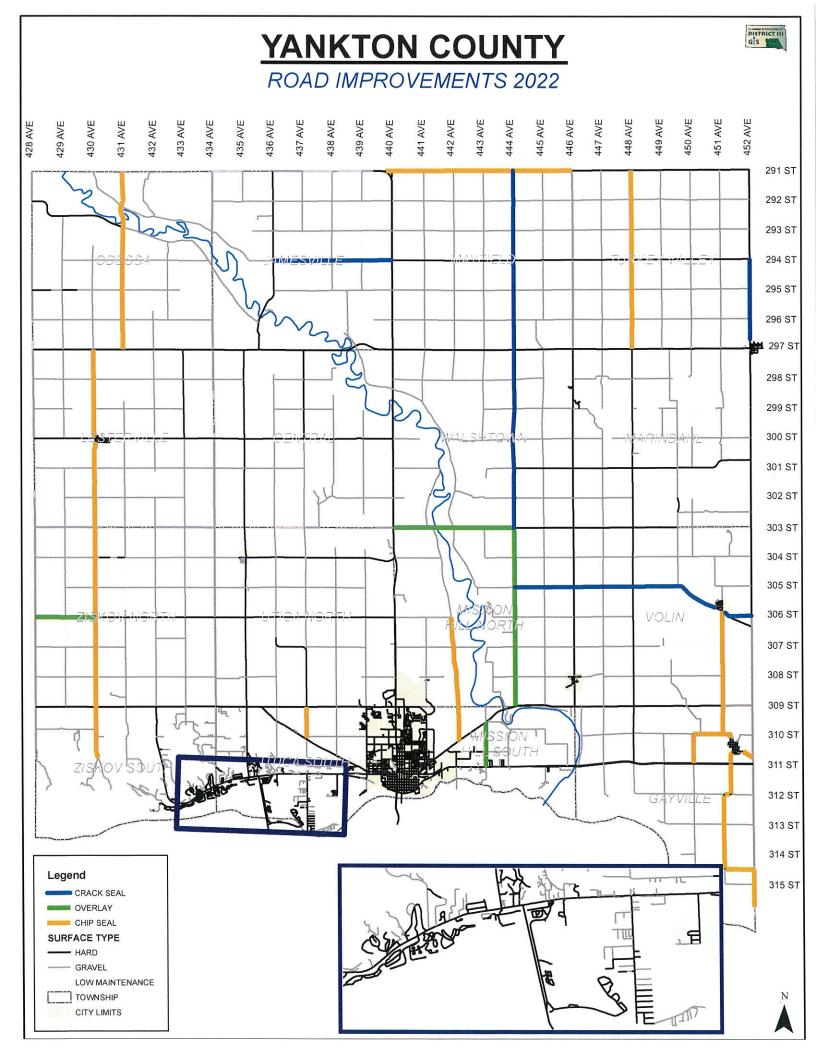
 Approved by SDDOT on _____

REVENUE SOURCES TABLE

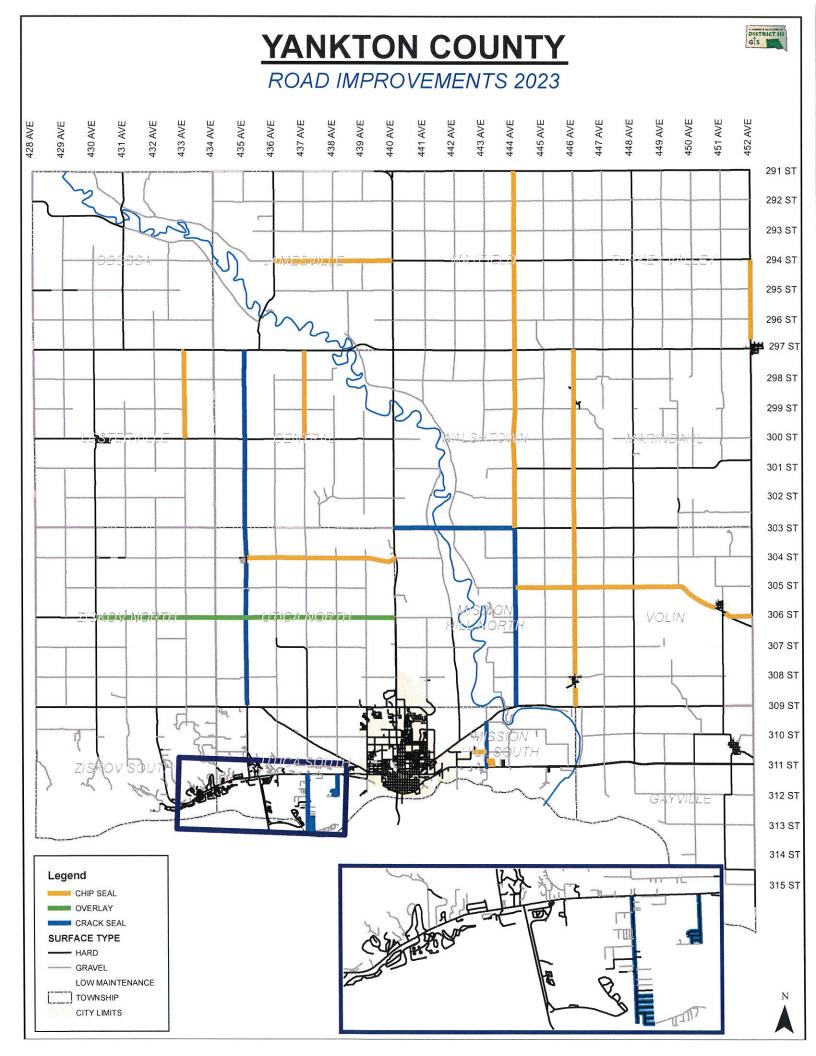
Account Description	2022	2023	2024	2025	2026
Local Funds					
General Funds-property tax	\$414,667	\$423,667	\$432,667	\$441,667	\$450,667
Motor Vehicle Licenses	\$1,800,000	\$1,850,000	\$1,900,000	\$1,950,000	\$2,000,000
Wheel Tax	\$560,000	\$600,000	\$650,000	\$700,000	\$750,000
Annual STP Payout Funds	\$260,000	\$270,000	\$280,000	\$290,000	\$300,000
Intergovernmental Funds					
Township Services					
State Funds					
PE - BIG (planning to apply for)		S	\$78,400	\$78,400	
PE - BIG (awarded by DOT)					
Preservation - BIG (planning to apply for)					
Preservation - BIG (awarded by DOT)					
Rehab/Repl - BIG (planning to apply for)	\$48,000	\$2,800,000			\$4,000,000
Rehab/Repl - BIG (awarded by DOT)					
Other (Match on STP Projects, Pavement Marking Prj.)	\$15,000	\$15,000	\$15,000	\$15,000	\$15,000
Federal Funds					
ТАР					
ER/FEMA					
OTHER (STP, Bridge, Signing, Hazard Elimination, SIB Loans)			\$98,340		
TOTAL	\$3,248,667	\$6,118,667	\$3,624,407	\$3,655,067	\$7,705,667

• For State and Federal Funds, only enter the applicable amount (i.e. 80% of total project cost).

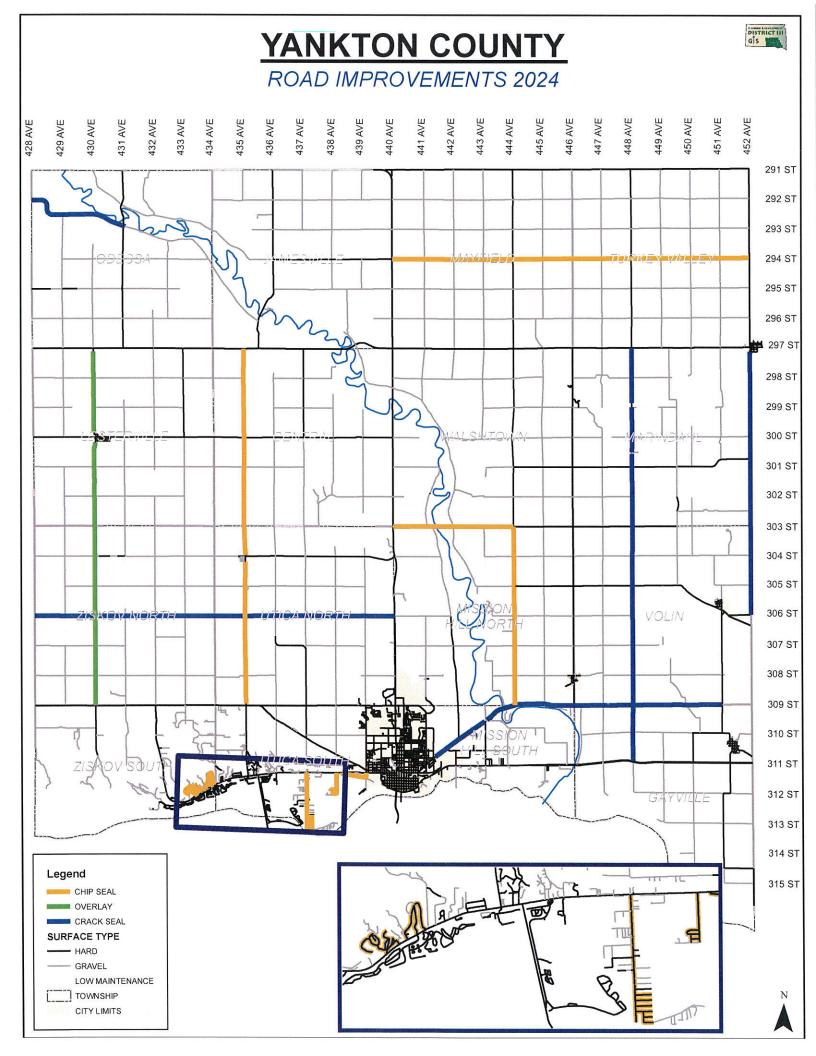
• Include both BIG funds awarded and BIG funds that will be applied for but not yet received.



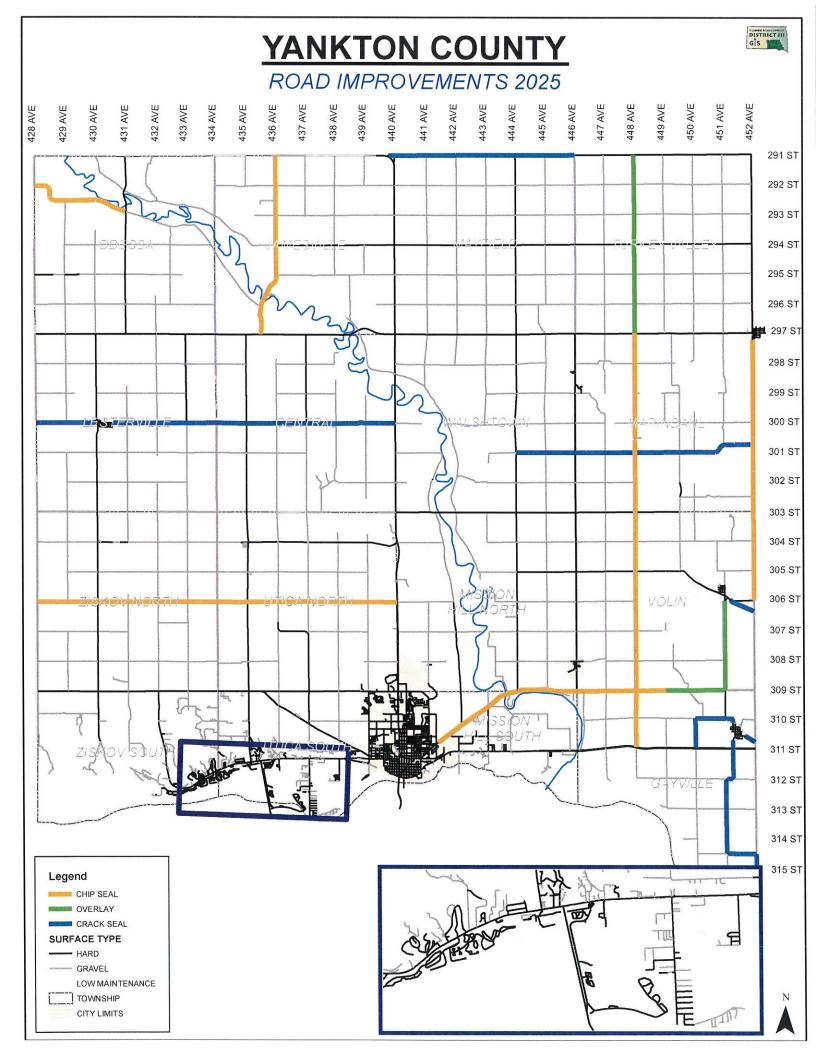
	VOF306	TVF452 MHC305,VOF305,		MAF444, WTF444	JAF294		ZKF306	9355CESD	MHF444	WTF303		GVC450, GVC310	9356CDB		MHCSWJRR	VOF451, GVF451, GVC451	TVF448	MAF291		LVF430, ZKF430, 9357C430	ODF	Work Type Hwy Road #	YANKTO
		8		TF444								/C310			~	/F451,				F430,		oad #	N COUN
	2022-305CR	2022-452CR		2022-444CR	2022-294CR		2022-306AO	2022-9355CESDAO	2022-444AO	2022-303A0		2022-450/310CS	2022-9356CDBCS		2022-MHCJRRCS	2022-451CS	2022-294CS	2022-291CS		2022-430CS	2022-434CS	Project #	YANKTON COUNTY PROJECT PLAN 2022
	452nd Ave.	Irene 305st St. (368) - trom 444th Ave. to	452nd Ave. (373) - from 294th St to	444th Ave. (369) - from 291st St. to 303rd St.	294th St (587) - from 436th Ave to US HWY 81		430th Ave	East Side Drive (102) - from Whiting Drive to SD HWY 50 306th St (207) - from 428th Ave to	444th Ave. (369) - from 303rd St. to 309th St.	303rd St (585) - from US HWY 81 to 444th Ave.		to 451st St.	to SD HWY 314 450th St. (367A) - from SD HWY 50	Deer BLVD (210) - from SD HWY 50	S.W. Jim River Rd (102) - from 306th St. to Whiting Dr.	451st Ave. (367) - from 306th St. to 316th St.	SD HWY46	446th Ave.	291st St. (365) - from US HWY 81 to	430th Ave. (213) - from SD HWY 46 to Boy Scout Rd.	431st Ave. (213) - from 291st St. to SD HWY 46	Road Information	AN 2022
	Mission Hill, Volin	Turkey Valley		Mayfield, Walshtown	Jamesville		Ziskov	93-55 (Mission Hill South)	Walshtown	Walshtown		Gayville	93-56 (Utica south)		Mission Hill	Volin, Gayville	Turkey Valley	Myafield		Lesterville, Ziskov, 9357(Ziskov South)	Odessa	Location (Township)	
TOTALS								Agri-business Grant														otherwise noted)	5
27.50 92.10	8.50	3.00		12.00	4.00	13.50	13 50	1.50	6.00	4.00	51.10	2.00	1.00	1 00	4.00	12.10	6.00	6.00		14.00	6.00	Miles	
	\$2,700.00	\$2,700.00	9	\$2,700.00	\$2,700.00		\$85,000.00	\$400,000.00	\$85,000.00	\$85,000.00		\$22,000.00	\$22,000.00	00 000 113	\$22,000.00	\$22,000.00	\$22,000.00	\$22,000.00		\$22,000.00	\$22,000.00	per mile	
\$74,250.00 \$2,818,450.00	\$22,950.00	\$8,100.00		\$32,400.00	\$10,800.00	\$1,820,000.00	\$1,600,000,00	\$600,000.00	\$510,000.00	\$340,000.00	\$1,124,200.00	\$44,000.00	922,000.00		\$88,000.00	\$266,200.00	\$132,000.00	\$132,000.00		\$308,000.00	\$132,000.00	Cost	1



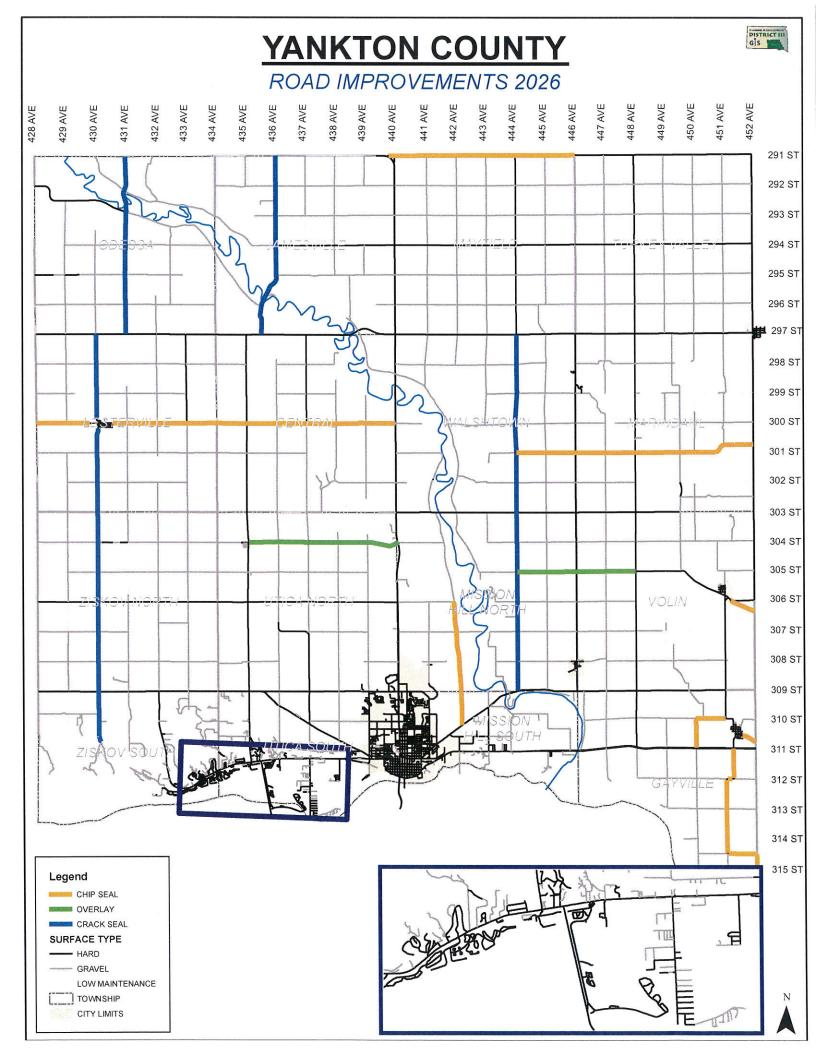
Miles Estimated Cost Estimated Cost </th <th>Work Type</th> <th>< 7</th> <th>9</th> <th>9</th> <th>9</th> <th>c</th> <th>Asphalt Overlay</th> <th>Z</th> <th>Crack Seal</th> <th>~</th> <th>2</th> <th>0</th> <th>9</th> <th>9</th> <th>.6</th> <th></th> <th></th>	Work Type	< 7	9	9	9	c	Asphalt Overlay	Z	Crack Seal	~	2	0	9	9	.6		
tt Road Information Location (Teamship) Funding (county unless) Funi	Hwy Road # Hwy Road # .VC433 .EC437 .EC437 .EC437 .EC437 .EC437 .EC437 .EC437 .EC437 .VF446, VOF446 .AC294 .AC294 .AC294 .AC444, WTF444	/IHC305,VOF305, /OF306	1355CALRD	1355CHD	355CSRD	JTF304		KF306, UTF306		VTF303	ЛНF444	EF435, UTF435	355CESD	356CDB	356CTPR		
formation Location (forwiship) Funding (county unless)	Hwy Road # Project # 433rd A Hwy Road # Project # 433rd A LVC433 2023-433CS to 300th CEC437 2023-437CS to 300th CEC437 2023-437CS to 300th VTF446, VOF446 2023-446CS 294th A VATF444, WTF444 2023-452CS Irene VAF444, WTF444 2023-444CS 303rd st	2023-305CS	2023-ALRDCS	2023-HDCS	2023-SACS	2023-304CS		2023-306AO		2023-303CR	2023-444CR	2023-435CR	2023-9355CESDCS	2023-D.B.S.CR	2023-T.P.CR		
Funding (county unless otherwise noted) Miles Estimated Cost per mile Estimated Cost Estimated Cos	Road Information 433rd Ave. (209) - from SD HWY 46 to 300th St. 437th Ave. (210) - from SD HWY 46 to 300th St. 446th Ave. (210) - from SD HWY 46 to 309th St. 294th St. (587) - from 436th Ave. to US HWY 81 452nd Ave. (373) - from 294th St to frene 444th Ave. (369) - from 291st St. to 303rd St.	305st St. (368) - from 444th Ave. to 452nd Ave.	Alumax Rd from Alcoa Rd. to East Side Dr.	Hastings Dr from Alumax Rd.	Sunrise Dr./Oak St from SD HWY 50 to East Side Dr.	304th St (585) - from 435th Ave to US HWY 81		306th St. (207) - From 430th Ave to US HWY 81		303rd St (585) - from US HWY 81 to 444th Ave.	444th Ave. (369) - from 303rd St. to 309th St.	435th Ave. (211) - from SD HWY 46 t	Last Side Drive (102) - from Whiting Drive to SD HWY 50	Deer BLVD (210) - from SD HWY 52 to Missouri River	52 to Kirby St.		
Funding (County unless otherwise noted) Miles per mile isper mile <td>Location (Township) Lesterville Central Walshtown, Volin Jamesville Turkey Valley Mayfield, Walshtown</td> <td>Mission Hill, Volin</td> <td>9355(Mission Hill South)</td> <td>9355(Mission Hill South)</td> <td>9355(Mission Hill South)</td> <td>Utica</td> <td></td> <td>Ziskov, Utica</td> <td></td> <td>Walshtown</td> <td>Walshtown</td> <td>Central, Utica</td> <td>93-55 (Mission Hill South)</td> <td>9356(utica South)</td> <td>9356(Utica South)</td> <td></td> <td></td>	Location (Township) Lesterville Central Walshtown, Volin Jamesville Turkey Valley Mayfield, Walshtown	Mission Hill, Volin	9355(Mission Hill South)	9355(Mission Hill South)	9355(Mission Hill South)	Utica		Ziskov, Utica		Walshtown	Walshtown	Central, Utica	93-55 (Mission Hill South)	9356(utica South)	9356(Utica South)		
Estimated Cost Estimated Cost Estimated Cost pper mile pper mile pper mile pper mile 00 \$22,000.00 pper mile pper mile 00 \$2,700.00 pper mile pper mile	Funding (County unless otherwise noted)																TOTALS
Estimated Cost Estim \$22,000.00 \$22,000.00 \$22,000.00 \$ \$22,000.00 \$ \$22,000.00 \$ \$22,000.00 \$ \$22,000.00 \$ \$22,000.00 \$ \$22,000.00 \$ \$22,000.00 \$ \$22,000.00 \$ \$22,000.00 \$ \$22,000.00 \$ \$22,000.00 \$ \$22,000.00 \$ \$22,000.00 \$ \$22,000.00 \$ \$22,000.00 \$ \$22,000.00 \$ \$22,000.00 \$ \$22,000.00 \$ \$2,000.00 \$ \$2,700.00 \$ \$2,700.00 \$ \$2,700.00 \$ \$2,700.00 \$ \$2,700.00 \$ \$2,700.00 \$ \$2,700.00 \$ \$2,700.00 \$ \$2,700.00 \$	Miles 3.00 12.00 4.00 3.00	8.50	0.50	0.20	0.50	5.00	51.70	10.00	10.00	4.00	6.00	12.00	1.50	2.00	1.50	27.00	88.70
\$2,0						\$22,000.00				\$2,700.00	\$2,700.00	\$2,700.00	\$2,700.00	\$2,700.00	\$2,700.00		
Cost Cost 264,000.00 264,000.00 264,000.00 264,000.00 264,000.00 264,000.00 264,000.00 264,000.00 264,000.00 264,000.00 264,000.00 264,000.00 264,000.00 264,000.00 264,000.00 271,000.00 211,000.00 211,000.00 211,000.00 211,000.00 211,000.00 211,000.00 211,000.00 211,000.00 2111,000.00 2110,000.00 2110,000.00 2110,000.00 2110,200.00 250,000.00 2510,200.00 2510,200.00 2510,200.00 2510,200.00 2510,200.00 2510,200.00 2510,200.00 2510,200.00 2510,200.00 252,400.00 254,050.00 2572,900.00 2572,900.00 2572,900.00	Estimated Total Cost \$66,000.00 \$66,000.00 \$264,000.00 \$88,000.00 \$88,000.00 \$86,000.00	\$187,000.00	\$11,000.00	\$4,400.00	\$11,000.00		\$1,137,400.00	\$850,000.00	\$850,000.00	\$10,800.00	\$16,200.00	\$32,400.00	\$4,050.00	\$5,400.00	\$4,050.00	\$72,900.00	\$2,060,300.00



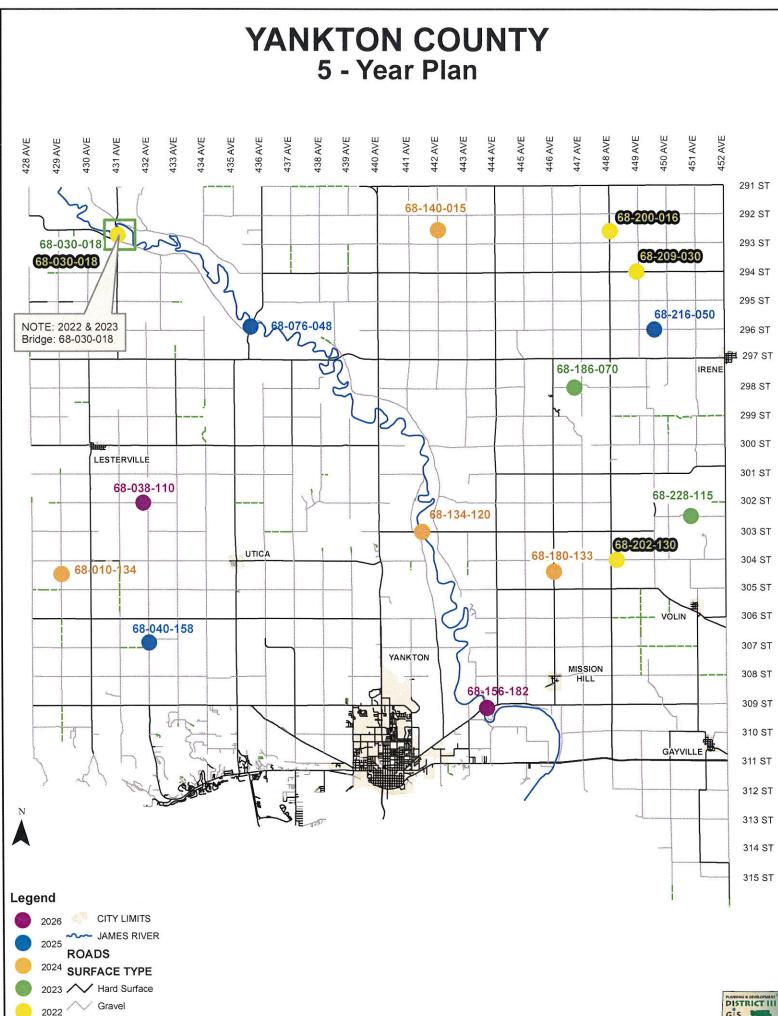
					Crack Seal			Asphalt Overlay									Chip Seal	Work Type	YANKTON COUNTY
	MDF452, VOF452	MDF448, VOF448, GVF448	9355F309, VOF309	ZKF306, UTF306	ODF292		LVF430, ZKF430		MAC294, TVC294	9357CEH	9357COH	9356CSRD	9356CTPR	9356CDB	MHF444	WTF303	CEF435, UTF435	Hwy Road #	YANKTON COU
	2024-452CR	2024-448CR	2024-309CR	2024-306CR	2024-292CR		2024-430AO		2024-294CS	2024-E.H.CS	2024-0.H.CS	2024-CSRD CS	2024-T.P.CS	2024-9356CDBCS	2024-444CS	2024-303CS	2024-435CS	Project #	YANKTON COUNTY PROJECT PLAN 2024
	452nd Ave. (373) - from SD HWY 46 to 306th St.	448th Ave from SD HWY 46 to SD HWY 50	<	306th St from 428th Ave. to US HWY 81	292nd St. (217) - from 428th Ave. to 431st St.		430th Ave. (213) - from SD HWY 46 to SD HWY 50		294th St.(587) - from US HWY 81 to 452nd Ave.	English Heights subdivision along SD HWY 52	Oak Hills subdivision along SD HWY 52	Chalk Stone Rd - from West City Limits Rd to SD HWY 52	Timberland Park Dr from SD HWY 52 to Kirby St.	Deer BLVD (210) - from SD HWY 52 to Missouri River	444th Ave. (369) - From 303rd St to 309th St	303rd St (585) - from US HWY 81 to 444th Ave.	435th Ave. (211) - from SD HWY 46 to SD HWY 50	Road Information	AN 2024
	Marindahl, Volin	Marindahl, Volin, Gayville	Volin	Ziskov, Utica	Odessa		Lesterville, Ziskov		Mayfield, Turkey Valley	9357(Ziskov South)	9357(Ziskov South)	9356(Utica South)	9356(Utica South)	93-56 (Utica South)	Mission Hill	Walshtown	Central, Utica	Location (Township)	
TOTAL																		Funding (County unless otherwise noted)	
49.00	9.00	14.00	10.50	12.00	3.50	12.00	12.00	42.25	12.00	1.50	2.25	1.00	1.50	2.00	6.00	4.00	12.00	Miles	
	\$2,700.00	\$2,700.00	\$2,700.00	\$2,700.00	\$2,700.00		\$85,000.00		\$44,000.00	\$22,000.00	\$22,000.00	\$22,000.00	\$22,000.00	\$22,000.00	\$22,000.00	\$22,000.00	\$22,000.00	Estimated Cost per mile	
\$132,300.00	\$24,300.00	\$37,800.00	\$28,350.00	\$32,400.00	\$9,450.00	\$1,020,000.00	\$1,020,000.00	00.000	\$528,000.00 Double Chip Seal	\$33,000.00	\$49,500.00	\$22,000.00	\$33,000.00	\$44,000.00	\$132,000.00	\$88,000.00	\$264,000.00	Estimated Total Cost	



	GVC451	 GVC450, GVC310	VOCBR			MAF291	LVF300, CEF300		VOF309		VOF451	TVF448			MDF452, VOF452	9355F309, VOF309	GVF448	MDF448, VOF448,	ZKF306, UTF306	JAF436	ODF292	Hwy Road #	YANKION
	2025-451CR	10 2025-450/310CR	2025-BRCR	301 2025-301CK	_	2025-291CR	0 2025-300CR		2025-309A0		2025-451AO	2025-448AO			152 2025-452CS	F309 2025-309CS	2025-448CS		06 2025-306CS	2025-436CS	2025-292CS	l# Project #	YANRION COUNTY PROJECT PLAN 2023
	to 316th St.		Ave.	452nd Ave. Bluff Road - from 306th St. to 452nd	301st St. (586) - from 444th Ave. to	291st St. (365) - from US HWY 81 to 446th Ave.	300th St. (212) - from 428th Ave. to US HWY 81		451st Ave	309th St (366) - from 449th Ave to	451st Ave (367) - trom 306th St. to 309th St.	SD HWY 46	448th Ave (408) - from 291st St. to		452nd Ave. (373) - from SD HWY 46 to 306th St.	Limits to 451st Ave. Volin	HWY 50	448th Ave from SD HWY 46 to SD	306th St from 428th Ave. to US HWY 81	436th Ave. (211) - from 291st St. to SD HWY 46	292nd St. (217) - from 428th Ave. to 431st St.	Road Information	
	Gayville	Gayville	Volin	waishtown, waringani		Myafield	Lesterville, Central		Volin		Volin	Turkey Valley			Marindahl, Volin	Volin	Marindahl, Volin, Gayville		Ziskov, Utica	Jamesville	Odessa	Location (Township)	
TOTALS																						Funding (County unless otherwise noted)	
36.00 102.25	6.50	2.00	1.00	8.50	0	6.00	12.00	11.00	11 00	2	3.00	6.00		22.20	9.00	10.50	14.00		12.00	6.25	3.50	Miles	
	\$2,700.00	\$2,700.00	\$2,700.00	\$2,700.00		\$2,700.00	\$2,700.00		\$85,000.00		\$85,000.00	\$85,000.00			\$22,000.00	\$22,000.00	\$22,000.00		\$22,000.00	\$22,000.00	\$22,000.00	Estimated Cost per mile	
\$97,200.00 \$2,247,700.00	\$17,550.00	\$5,400.00	\$2,700.00	00.005,22¢		\$16,200.00	\$32,400.00	ουν.υνυ.	\$170,000.00		\$255,000.00	\$510,000.00		\$1,213,300.00	\$198,000.00	\$231,000.00	\$308,000.00		\$264,000.00	\$137,500.00	\$77,000.00	Estimated Total Cost	



		JAF436 20	WTF444, MHF444 20	LVF430, ZKF430, 9357-430 20	ODF431 20		MHF305, VOF305 20	UTF304 20		GVC451 20	GVC450, GVC310 20	VOCBR 20	MHCSWJRR 20			LVF300, CEF300 20	WTC301, MDC301 20	Hwy Road #
		2026-436CR	2026-444CR	2026-430CR	2026-431CR		2026-305AO	2026-304AO		2026-451CS	2026-450/310CS	2026-BRCS	2026-MHCJRRCS		2026-291CS	2026-300CS	2026-301CS	Project #
		436th Ave. (211) - from 291st St. to SD HWY 46	444th Ave. (369) - from SD HWY 46 to 309th St.				305th St. (368) - from 444th Ave. to 448th Ave.	304th St. (585) - from Utica to US HWY 81		to 316th St.		Ave.	St. to Whiting Dr.	S.W. Jim River Rd (102) - from 306th	291st St. (365) - from US HWY 81 to 446th Ave.	300th Ave. (212) - from 428th Ave. to US HWY 81	301st St. (586) - from 444th Ave. to 452nd Ave.	Road Information
		Jamesville	Walshtown, Mission Hill	9357(Ziskov South)	Jamesville		Mission Hill, Volin	Utica		Gayville	Gayville	Volin	Mission Hill		Myafield	Lesterville, Central	Walshtown, Marindahl	Location (Township)
TOTALS																		Funding (County unless otherwise noted)
87.50	38.25	6.25	12.00	14.00	6.00	9.25	4.00	5.25	40.00	6.50	2.00	1.00	4.00		6.00	12.00	8.50	Miles
		\$2,700.00	\$2,700.00	\$2,700.00	\$2,700.00		\$85,000.00	\$85,000.00		\$22,000.00	\$22,000.00	\$22,000.00	\$22,000.00		\$22,000.00	\$22,000.00	\$22,000.00	Estimated Cost per mile
\$1,769,525.00	\$103,275.00	\$16,875.00	\$32,400.00	\$37,800.00	\$16,200.00	\$786,250.00	\$340,000.00	\$446,250.00	2880,000.00	\$143,000.00	\$44,000.00	\$22,000.00	\$88,000.00	•	\$132,000.00	\$264,000.00	\$187,000.00	Estimated Total Cost



V Low Maintenance



(-	YANKTON CC	YANKTON COUNTY BRIDGES									
VANKTON COUNTY	5-Year Plan										
1	2022-2026				Estimated Cost	d Cost					
Completion Year	Structure No	Approximate Address	Location (Township)	County	Anticipated Grant	Federal Funding	State Funding	TOTAL COST	Length	Width	Type of Projects
2022	2022 68-200-016	1.6 miles south of Center Point	Turkey Valley	\$250,000.00				\$250,000.00	36.5 feet	26 feet	replacement
	68-209-030	3.0 miles north and 3.1 miles west of Irene	Turkey Valley	\$250,000.00				\$250,000.00	31 feet	20 feet	replacement
		4 miles north and 2.2 miles east of	Malia	¢7E 000 00				\$ 75 000 00	30 fact	JA foot	ranhaco with culvants
	051-202-202	7.2 miles north and 1 mile east of			¢ 10 000 00				271 8 foot	20 foot	Apply for BIG
	010-000-00		TOTAL	\$587,000.00		\$0.00	\$0.00	Ş			
2023	2023 68-186-070	5.4 west and 1 mile south of Irene	Marindahl	\$200,000.00				\$200,000.00	21.8 feet	16 feet	replace with box culvert
	68-228-115	3.5 miles north of Volin	Marindahl	\$325,000.00				\$325,000.00	34.5 feet	16 feet	replacement
	60 030 010	7.2 miles north and 1 mile east of	Chasses	\$700,000,000	\$2 800 000 00			\$3 500 000 00	371 8 feet	30 feet	BIG replacement
	010-000		TOTAL	is .		\$0.00	\$0.00	1000,00			
4000	2024 68-180-133	1.7 miles north and 5 miles west of Volin	Volin	\$350,000.00				\$350,000.00	53.6 feet	32 feet	replacement
	and the second sec	6.4 miles east and 1 mile north of							and the second second as the second sec		
	68-134-120	Utica	Walshtown	\$19,600.00	\$78,400.00			\$98,000.00	454 feet	30 feet	apply for BIG P.E.
	68-010-134	6.0 miles west and .4 miles south of Utica	Ziskov	\$21,660.00		\$98,340.00		\$120,000.00	22.2 feet	18 feet	bridge removal
	68-140-015	4.5 miles north and 10miles west of Irene	Mavfield	\$275,000.00				\$275,000.00	31 feet	23 feet	replacement
			TOTAL	\$666,260.00	\$78,400.00	\$98,340.00	\$0.00				
2025	2025 68-076-048	8.1 miles north and .5 miles east of Utrica	Jamesville	\$19.600.00	\$78.400.00			00.000,86\$	426.5 feet	24 feet	apply for BIG P.E.
	60 040 1E0	3.0 miles west and 2.8 miles south of	Ziekow	\$175 000 00				\$1.75,000,00	22.2 feet		replace with concrete box culvert
	00-1-0-00 68-716-050	2.4 miles west and 1 mile north of Irene	Turkev Vallev	\$340.000.00				\$340,000.00	40.6 feet	18 feet	replacement
			Total	\$534,600.00	\$78,400.00	\$0.00	\$0.00				
2026	2026 68-038-110	2.0 miles south and 1.8 miles east of Lesterville		\$250,000.00				\$250,000.00	33.9 feet	16 feet	replacement
	68-156-182	1.1 miles south and 2.4 miles west of Mission Hill	Mission Hill	\$2,800,000.00	\$4,000,000.00			\$6,800,000.00	426.5 feet	28.0 feet	Apply for BIG replacement
			TOTAL	TOTAL \$3.050.000.00 \$4.000.000.00	\$4.000.000.00	\$0.00	\$0.00	\$7,050,000.00			

Bridge Number	Sufficiency Rating	Condition	Eligible for Replace Grant?	BIG SCORE	Estimated Replacement Cost	20% of Replacement Cost		Type of Road Carried	Modified Need based on Sufficiency Rating and Type of Road
68-030-018	23.0	Poor	Yes	46.77	\$4,197,000	\$839,400	1	County Asphalt	18.4
68-229-080	28.0	Poor	No	42.92	\$634,400	\$126,880	4	Minimum Maintenance	28.0
68-019-015	37.9	Poor	Yes	44.82	\$528,400	\$105,680	1	County Asphalt	30.3
68-228-115	32.2	Poor	Yes	29.57	\$602,000	\$120,400	3	Township Gravel	30.6
68-156-182	45.8	Fair	No	48.54	\$4,755,000	\$951,000	1	County Asphalt	36.6
68-180-133	45.8	Fair	Yes	38.54	\$612,600	\$122,520	1	County Asphalt	36.6
68-216-050	41.0	Fair	Yes	40.09	\$602,600	\$120,520	3	Township Gravel	39.0
68-202-130	41.5	Fair	No	42.48	\$602,600	\$120,520	3	Township Gravel	39.4
68-147-138	43.4	Fair	No	43.88	\$592,000	\$118,400	3	Township Gravel	41.2
68-140-015	47.0	Fair	Yes	29.53	\$581,400	\$116,280	2	County Gravel	42.3
68-038-110	46.8	Fair	No	40.33	\$602,600	\$120,520	3	Township Gravel	44.5
68-186-070	47.4	Fair	Yes	41.02	\$454,200	\$90,840	3	Township Gravel	45.0
68-200-015	57.1	Fair	No	41.1	\$602,600	\$120,520	1	County Asphalt	45.7
68-239-080	46.2	Fair	No	42.73	\$528,400	\$105,680	4	Minimum Maintenance	46.2
68-040-158	49.5	Fair	Yes	40.7	\$475,400	\$95,080	3	Township Gravel	47.0
68-209-030	60.0	Good	Yes	40.1	\$581,400	\$116,280	1	County Asphalt	48.0
68-076-048	62.2	Good	No	30.38	\$5,036,000	\$1,007,200			49.8
68-134-120	62.9	Good	No	34.73			1	County Asphalt	Sector of the South Article of the A
68-050-159	57.8	Fair	No		\$4,740,000	\$948,000	1	Contraction of the contraction of the	50.3
68-080-163	54.8			38.42	\$528,400	\$105,680	2	County Gravel	52.0
68-213-040		Fair	Yes	35.11	\$581,400	\$116,280	3	Township Gravel	52.1
	57.1	Fair	Yes	34.92	\$602,600	\$120,520	3	Township Gravel	54.2
68-231-149	68.6	Good	No	18.88	N/A	N/A	1	County Asphalt	54.9
68-043-023	57.8	Fair	Yes	38.42	\$549,600	\$109,920	3	Township Gravel	54.9
68-196-110	58.9	Fair	No	43.41	\$528,400	\$105,680	3	Township Gravel	56.0
68-036-160	56.3	Fair	No	34.75	\$443,600	\$88,720	4	Minimum Maintenance	56.3
68-070-113	78.4	Good	No	23.47	N/A	N/A	1	County Asphalt	62.7
68-116-131	79.1	Good	No	17.66	N/A	N/A	1	County Asphalt	63.3
68-020-123	79.5	Good	No	21.77	N/A	N/A	1	County Asphalt	63.6
68-130-168	67.0	Good	No	38.99	\$475,400	\$95,080	3	Township Gravel	63.7
68-232-097	79.7	Good	No	12.8	N/A	N/A	1	County Asphalt	63.8
68-043-014	73.2	Good	No	41.26	\$1,365,000	\$273,000	2	County Gravel	65.9
68-061-022	74.2	Good	No	31.25	\$475,400	\$95,080	2	County Gravel	66.78
68-012-130	75.2	Good	No	16.74	N/A	N/A	2	County Gravel	67.7
68-213-140	90.5	Good	No	15.98	N/A	N/A	1	County Asphalt	72.4
68-200-155	90.7	Good	No	10.07	N/A	N/A	1	County Asphalt	72.6
68-237-220	76.8	Good	No	15.13	\$549,600	\$109,920	3	Township Gravel	73.0
68-198-140	91.7	Good	No	14.68	N/A	N/A	1		73.4
68-137-144	81.7	Good	No	17.38	N/A	N/A	2	County Gravel	73.5
68-143-020	78.8	Good	No	27.31	\$602,600	\$120,520	3	Township Gravel	74.9
68-060-109	79.7	Good	No	15	N/A	N/A	3	Township Gravel	75.7
68-150-028	80.7	Good	No	15.09	N/A	N/A	3	Township Gravel	76.7
68-157-040	80.7	Good	No	15.69	N/A	N/A	3	Township Gravel	76.7
68-199-010	80.7	Good	No	15.79	N/A	N/A		Township Gravel	
68-210-031	80.7	Good	No	14.85	0.00				76.7
68-220-059	80.7				N/A	N/A	3	and all and an	76.7
68-233-140	80.7	Good	No	14.85	N/A	N/A		Township Gravel	76.7
68-237-140		Good	No	15.39	N/A	N/A	3	Township Gravel	76.7
	80.7	Good	No	15.39	N/A	N/A	3	Township Gravel	76.7
68-230-162	98.7	Good	No	19.24	N/A	N/A		County Asphalt	79.0
68-138-194	99.8	Good	No	16.23	N/A	N/A		County Asphalt	79.8
68-160-042	99.9	Good	No	11.7	N/A	N/A	1	County Asphalt	79.9
68-200-103	99.9	Good	No	10.26	N/A	N/A	1	County Asphalt	79.9
68-070-158	100.0	Good	No	N/A	N/A	N/A	1	County Asphalt	80.0
68-090-171	100.0	Good	No	10.7	N/A	N/A	1	County Asphalt	80.0
68-110-185	100.0	Good	No	9.32	N/A	N/A	1	County Asphalt	80.0
68-180-072	100.0	Good	No	8.8	N/A	N/A	1	County Asphalt	80.0
68-198-100	100.0	Good	No	0	N/A	N/A	1	County Asphalt	80.0
68-217-030	100.0	Good	No	13.58	N/A	N/A	1	County Asphalt	80.0
68-230-159	100.0	Good	No	0	N/A	N/A	1		80.0
	91.7	Good	No	13.98	N/A	N/A		County Gravel	82.5
68-230-130									
68-230-130 68-050-105	92.7	Good	No	22.67	N/A	N/A	2		
		Good Good	No	22.67 8.47	N/A N/A	N/A N/A		County Gravel County Gravel	83.4 85.5

Bridge Number	Sufficiency Rating	<u>Condition</u>	Eligible for Replace Grant?	BIG SCORE	Estimated Replacement Cost	20% of Replacement Cost		Type of Road Carried	Modified Need based on Sufficiency Rating and Type of Road
68-030-118	91.7	Good	No	13.34	N/A	N/A	3	Township Gravel	87.1
68-080-115	91.7	Good	No	13.74	N/A	N/A	3	Township Gravel	87.1
68-199-150	91.7	Good	No	14.08	N/A	N/A	3	Township Gravel	87.1
68-098-112	100.0	Good	No	9.2	N/A	N/A	2	County Gravel	90.0
68-137-088	100.0	Good	No	N/A	N/A	N/A	2	County Gravel	90.0
68-100-170	100.0	Good	No	8.66	N/A	N/A	3	Township Gravel	95:0
68-170-061	100.0	Good	No	0	N/A	N/A	3	Township Gravel	95.0
68-215-010	100.0	Good	No	10.55	N/A	N/A	3	Township Gravel	95.0
68-226-090	100.0	Good	No	14	N/A	N/A	3	Township Gravel	95.0
Average Suff. Rating	75.1								
Average Replaceme	ent Cost				\$1,078,381.82	\$215,676.36]		
Sufficiency Ratings		Percent							
100-60 (Good Condi 60-40 (Fair Conditio	Self and	70% 24%						10 A A A A A A A A A A A A A A A A A A A	
60-40 (Fair Conditio	224.0	2476				If struct	ure i	has a sufficiency less than 40	or has a sufficiency

Sufficiency Ratings 100-60 (Good Condition) 60-40 (Fair Condition) < 40 (Poor Condition)

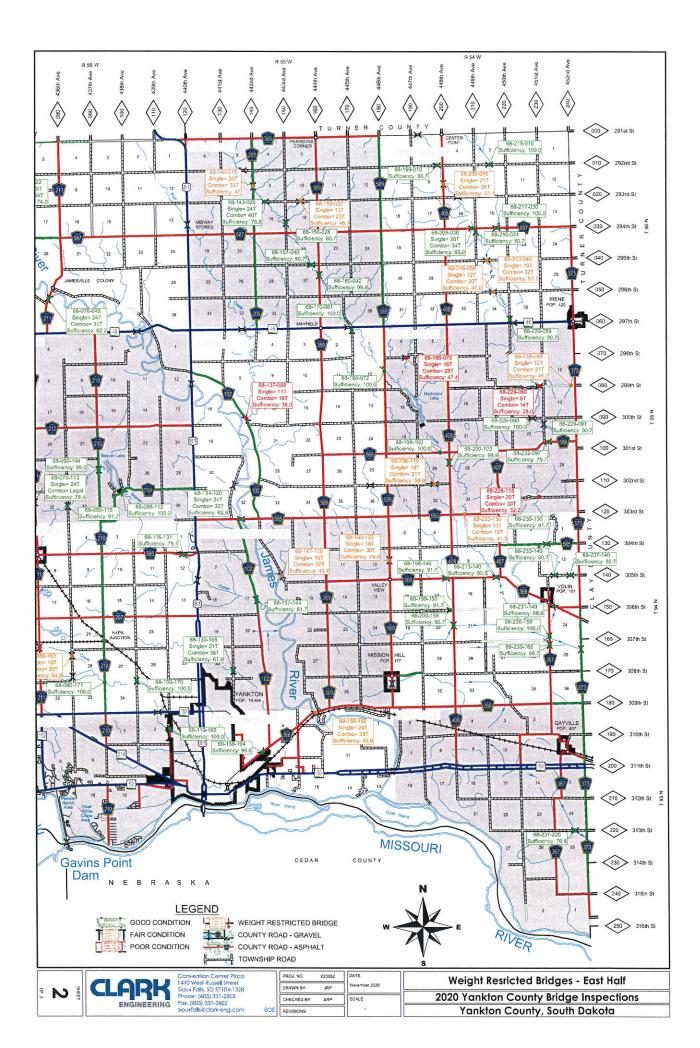
n)	
n)	

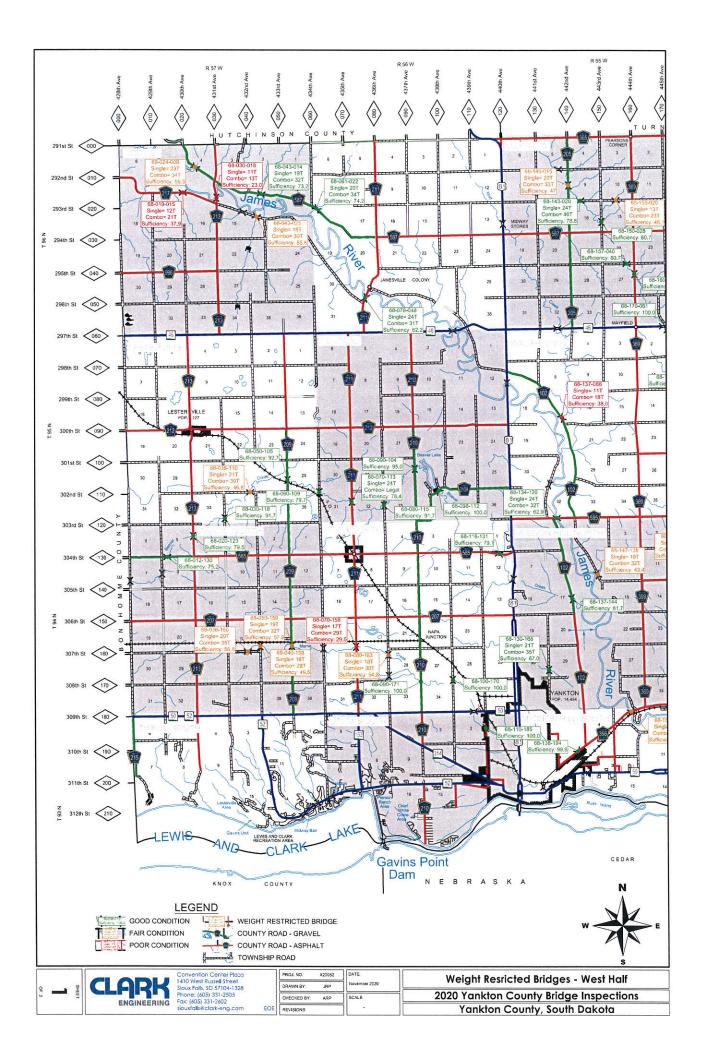
6%

If structure has a sufficiency less than 40 or has a sufficiency between 40 and 60 and is eligible for replacement. If structure has sufficiency between 40 and 50 but is not eligible for replacement. If structure has sufficiency above 60.

Type of Road Carried 1 County Asphalt

- 2 County Gravel 3 Township Gravel
- 4 Minimum Maintenance





Project Status List - Roads

Location	Description	Year	Status
436th Ave. (211) - from 291st St. to SD HWY 46	CHIP SEAL	2021	Complete
300th Street (212) - 428th Ave to SD Hwy 81	CHIP SEAL	2021	Complete
306th Ave. (207) - from 428th Ave. to US HWY 81	CHIP SEAL	2021	Complete
446th Ave. (589) - from US HWY 46 to SD HWY 50	CHIP SEAL	2021	Complete
301st St. (586) - from 444th Ave. to 452nd Ave.	CHIP SEAL	2021	Complete
451st St. (367) - from SD HWY 50 to 316th St.	CHIP SEAL	Added to 2021	Complete
Bluff Road - from 306th St to 452nd Ave.	CHIP SEAL	Added to 2021	Complete
431st Ave. (213) - from 291st St. to SD HWY 46	EDGE REPAIR/PATCH	2021	Cancelled
430st Ave. (213) - from SD HWY 46 to Boy Scout Rd	_ EDGE REPAIR/PATCH	2021	Cancelled
452nd Ave. (373) - from Irene to 306th St.	_ EDGE REPAIR/PATCH	2021	Cancelled
451st St. (367) - from 306th St. to 316th St.	EDGE REPAIR/PATCH	2021	Cancelled
451st St. (367) - from 306th St. to 316th St.	_ EDGE REPAIR/PATCH	2021	Complete
304th St. (585) - from 435th Ave. to US HWY 81	_ CRACK SEAL	2021	Incomplete
303rd St. (585) - from US HWY 81 to 444th Ave.	CRACK SEAL	2021	Incomplete
444th Ave. (369) - from 291st St. to 309th St.	CRACK SEAL	2021	Incomplete
448th Ave. (408) - from 291st St. to SD HWY 46	CRACK SEAL	2021	Incomplete
452nd Ave. (373) - from 294th St. to SD HWY 46	_ CRACK SEAL	2021	Changed to overlay
309th Ave.(366) - from 444th Ave. to 451st Ave.	CRACK SEAL	2021	Incomplete
300th St.(212) - from 428th Ave to US HWY 81	CRACK SEAL	Added in 2021	Complete

Project Status List - Bridges

		Location		
Structure No	Approximate Address	(Township)	Type of Projects	Status
	4.0 miles north and 8.5 miles			
68-155-020	west of irene	Mayfield	replace with culverts	Complete
	8.2 miles north and .4 miles		1990 - Alexandra Alexandro II. Marcano Marcano IV Bartana da Bartana da Bartana da Bartana da Bartana da Bar	
68-024-008	east of Lesterville	Odessa	replace with culverts	Complete
	7.6 miles north and 2.3			
68-043-014	miles east of Lesterville	Odessa	(STP) replacement	In Progress
	2.8 miles south and 10.3			
68-137-088	miles west of Irene	Walshtown	replacement	Complete
	4 miles north and 2.2 miles			
68-202-130	east of Mission Hill	Volin	replace with culverts	Changed to 2022
	3.2 miles north and 3.3			To be completed
68-147-138	miles west of Mission Hill	Mission Hill	replace with culverts	this fall
	6.4 miles east and 1 mile			
68-134-120	north of Utica	Walshtown	Apply for BIG Rehab	Cancelled
	1.1 miles south and 2.4			
68-156-182	miles west of Mission Hill	Mission Hill	BIG P.E. Grant	In Progress
	7.2 miles north and 1 mile		Apply for BIG	Not awarded - plan
68-030-018	east of Lesterville	Odessa	Replacement	to reapply in 2022
	7.5 miles north and 0.1		replace with box	To be completed
68-019-015	miles west of Lesterville	Odessa	culvert	this fall

Notices

9+11+14 PUBLIC NOTICE n County is in the p and Bridge Improvement

1473. shed twice at the total approxi cost of \$11.46. **USD Social Work Professor Appointed**

to Global Council

VERMILLION — Soonhee Roh, Ph.D., professor in the Department of Social Work at the University of South Dakota, has been appointed to serve on the council on Global Social Issues of the Council of Social Work Education. Roh's three-year term will involve working in concert with the Commission on Global Social Work Education and

social work and education and social work and education organizations to strengthen the social work profession.

Freeman From Page 1

transported to the Freeman hos-pital. He was wearing a seatbelt. Charges are pending against Langland, according to Mangan. The second vehicle, a 2016 **Terence 'Terry'** Taggart

Langland, according to Mangan. The second vehicle, a 2016 Chevrolet Corvette, was driven by a Tsyeer of man. He sus-ting of the second of the second and the second of the second ing of the second of the second vehicle due to Marsy's Law. The South Dakota Highway Pariol is investigating the crash.

Follow @RDockendorf on Twitter.

COVID From Page 1

The University of South Dako-ta online portal Monday showed seven active cases (5 students, 2 staff), down seven from Friday. The number in quarantine/isola-tion dropped by six to 20, includ-imageneric sectors of the sector tion dropped by six to 20, mean ing one on campus (-5). Late Monday, Mount Marty University reported no active cases, which was unchanged

University reported no active cases, which was unchanged from Thursday. In the weekly update of com-munity spread levels across the state. Turner County's level was lowered from high to substantial community spread. In the area, substantial community spread, while all other counties are in the high category. Statewide, 33 of the state's 66 counties were shown with high form last week.

Tox Constant on the

he eved on the Clay County Conservation Board for many years, and was also President of the Clay County Park and was very instrumential in the growth of the campcouncies of the compound the campcouncies of the compound the campcouncies of the compound the samp councies of the compound the compound the compound the compound the samp councies of the compound the



Lorraine Baltzer was a resident of the Scotland Good Samaritan Society where she passed away on Wednesday. September 7. Sozil at the age of 93 years. A memorial service for Lorraine will be held at 11 a.m. Friday. September 17. 2021 at Scotland Community Church. Lorraine Dorothy Guthmiller was born on July 16, 1928 in rurail Huichinson County near was born on July 16, 1928 in rural Hutchinson County near Freeman, South Dakota to Albert and Mabel (Gullickson) Guthmiller. She attended rural country school and Menno High School. Lorraine was united in marriage to Eimer Baltzer on December 29, 1946 in Parker,

John Hess John Hess John Saver Hess was born July 21, 1941 to Lowell M and Laura (Hasse) Hess al Scotland, South Dakota. John graduated from Scotland High School in 1939. Following high school hest attended college al Southern Stypenfield. So Heegen with a Bachelor's Degree in Sec-ondary Education. He Baught school in Indiana and one year in Scotland grior to moving to the family farm. He lowed farming and being back on the family darry farm and had said many times. Three was noth-ing he would rather do." John marring da hest actioners on August 3. 1981 at Soux Falls, SD. John and Metha celebrated dysears of marriage August 3.

40 years of marriage August 5, 2021.

Vermillion with burial at a later date. Visitation will begin at 5:00 p.m. on Tuesday, September 14 with a rosary followed by a praver service P Taggart prayer service at 7:00 p.m. all at the church.



Yankton Press & Dakotan September 14, 2021

Roberta Lute

Roberta Jean Lute, 84, of Laurel, Nebraska, died Satur-day, Sept. 11, 2021, at Hillcrest Care Center in Laurel. Funeral services will be Wednesday, Sept. 15, at 10:30





Scotland for seven years. Lorraine took pride in host-ing family gatherings and cher-shed the time she spent with her children, gatachildren and great grandchildren. She was preparing her family's havorites. Lorraine was a member of the Scotland Community Church and was active with the women's fellowships. Eimer was a WWI veteran and Lor-raine was an ember of the was a Will veteran and Lor-raine was a member of the Paul Grosshuesch VFW Post #2296 women's auxiliary of Scotland and she took great pride in serving as a color bearer for many years. Lorraine will live on in the hearts of her four children: Dale (Lori) Baltzer of Scotland,

nephews. In addition to her parents Al-bert and Mabel Guthmiller, she was preceded in death by Elmer her husband of 66 years; her son Terry Baltzer; her daughter the family trips in the fall to Wisconsin Dells or Rapid City. He had a unique sense of humor, that he inherited from his dad, and always had a joke readult to the Melissa Tucker and Jaymie Bloch; Catherine (James) Hunt and children Jimmy Hunt and Alison Hunt; one son, John (Stacy) Hess and children Mercede and Dawee Hese

ready to tell. In addition to being the best husband, father and grandfather, John was a devout Christian and dedicated his life

Christian and dedicated his life to Jesus. John passed away Wednes-day, September 8, 2021 at Menno-Olivet Care Center at the age of 80. John is preceded in death barn flees such Joseph and Martha Winckler. Surviving, in addition to his wife, Metha Hess are his three daughters. Lan addition to his in dighters. Jana (Tad) Asaten and Joshua Kasters. Shawan and Joshua Kasters. Shawan

a.m. at United Methodist Church in Laurel with the Rev. Patrick Broz officiating, Burial will be at the Laurel Cemetery in Laurel. Visitation will be Wednes-

Visitation will be Wednes-day, at church, from 9 a.m. until service time at 10:30 a.m. Arrangements are under the direction of the Wintz Funeral Home in Laurel.

Kevin Rowell

Kevin Rowell Kevin E. Rowell, 57, of Yank-ton passed away Saturday, Sept. 11, 2021, at Avera Sacred Heart Hospital in Yankton. Memorial services will be 1 a.m. Saturday, Sept. 18, at The Church of Jesus Christ of Latter-day Sants, Vermillion, 20 South Mickelson Dr., Vermillion, D5 37068 with President Paul Formisano officiating: The Opsah-Kostel Funeral Home & Crematory, Yankton,



AL 628-7770 WWW

(Stacy) ress and children Mercede and Dawson Hess along with step-daughters, Savanna, Samantha and Sierra Sioux Deutscher; three step-sons, Perry (Mary) Anderson and children Christopher Anderson, Dustin Anderson: Bruce (ind) Anderson and children (ind) Anderson and children and Jordan Anderson; Bruce (Linda) Anderson and children Adam Anderson and Ashley Anderson, and Mark (Pat) Anderson and children Brett Anderson and Eric Anderson;

one step-daughter, Tracy Hill (Barry Wiens) and children Billy Pitchford, Dean Pitchfor Michaela Hill and Dakota Hill; 18 great-grandchildren; and Joshua Kasten; Shawna (Dave) Suurmeier and children brother, James (Karen) Hess; one sister, Donna Muhmel and

is assisting with the service details.

Peggy (Ron) Zink of Sterling, Colorado, James Baltzer of Madison and Jerry Baltzer of Scotland; eight grandchildrer Jason (Kristi) Baltzer, Ryan

Jason (Kristi) Baitzer, Ryan Kronaizl, Anthony Baltzer, Nicole (Jerry) Caton, Andrea (Aaron) Legband, Ashley (Frank) Doerksen, Cody (Sta-cey) Zink, and Haley (Tyler)

Cey) Zink, and Haley (Tyler) Vandenbark; 13 great-grand-children; daughter-in-law Linda Ulmer; sister Marge Sorenson; sister-in-law Betty Guthmiller, and numerous nieces and

Gary Anderson

Gary Anderson, 79, of Wagner died Thursday, Sept. 9, 2021, at the Good Samaritan Society in Wagner, with family by his side. Society in wagner, with namy by his side. Funeral services are 10:30 am. Friday, Sept. 17, at the United Methodist Church in Wagner. Burial is in the Rosehill Cemetery in Parker. Visitation is Thursday at the church from 5-7 p.m., followed by a Prayer Service at 7 p.m. Peters Funeral Home in Wagner is in charge of arrange. Wagner is in charge of arrange-ments.

Donna Pedersen Donna Pedersen, 82, of Miller died Saturday, Sept. 11, 2021, at the Good Samaritan





many nieces and nephews. In lieu of flowers, memorials may be made in John's honor, to Salem Reformed Youth and Menno-Olivet Care Center. A private family service will be held for John Hess on Saturday, September 18, 2021 at Salem Reformed Church in Menno, SD.

Yankton Press & Dakotan September 14, 2021



An

Society in Miller. Funeral services are 1:30 pm. Wednesday, Sept. 15, at the Springfield Community Church in Springfield. Burial is in the Springfield Cemetery, rural Systameters, Sector 200-130 Visitation will be Wednes-day from 12:30-1:30 p.m. at the Church.

church. Peters Funeral Chapel in Springfield is in charge of ar-rangements.

Rodney Hartley

Kooney Hartley 66, of Wag-ner died Saturday, Sept. 11, 2021, at Avera McKennan Hospital in Sioux Falls. Funeral services are 11:30 am. Thursday. Sept. 16, at the All Trubs Fellowship Church in Wagner. Burial is in the ZCB. Cemetery. rural Wagner. Visitation is Wednesday rom 5.8, om at the Peters from 6-8 p.m. at the Peter Funeral Home in Wagner.





30 John Hess

After his retirement from farming. John enjoyed helping Metha with their craft business and did all the wood working for her crafts. John always looked forward to visits from the grandidds and their trips with them out west. He was a history buff and lowef South Dakota old west history. He also treasured

Lorraine Baltzer

long farmer's

Yankton County

2022-2026

Public Meetings Township Coordination Letters Attendance Listing Public Comments

YANKTON COUNTY



3302 W City Limits Road • Yankton, SD 57078 Ph: 605-260-4473 • Fax: 605-260-4492

September 2, 2021

Jim Ryken Gayville Township 31321 451st Ave. Gayville, SD 57031

RE: Public Meeting for 5-Year Highway & Bridge Plan

Dear Jim Ryken,

Please be advised that we will be having a public meeting to discuss the 5-Year Highway and Bridge Improvement Plan. This will be held on Wednesday, September 15, 2021, at 10:00 am at the Yankton County Commissioner's Meeting Room.

This meeting is open to the public to encourage discussion in regards to our tentative plan.

If you have any questions, please contact the highway office.

Thank you,

Mike Sedlacek Yankton County Highway Superintendent



3302 W City Limits Road • Yankton, SD 57078 Ph: 605-260-4473 • Fax: 605-260-4492

September 2, 2021

Darwin Kirschenman Jamesville Township 43617 293rd St. Menno, SD 57045

RE: Public Meeting for 5-Year Highway & Bridge Plan

Dear Darwin Kirschenman,

Please be advised that we will be having a public meeting to discuss the 5-Year Highway and Bridge Improvement Plan. This will be held on Wednesday, September 15, 2021, at 10:00 am at the Yankton County Commissioner's Meeting Room.

This meeting is open to the public to encourage discussion in regards to our tentative plan.

If you have any questions, please contact the highway office.

Thank you,

Mike Sedlacek Yankton County Highway Superintendent



3302 W City Limits Road • Yankton, SD 57078 Ph: 605-260-4473 • Fax: 605-260-4492

September 2, 2021

Terry Jensen Marindahl Township 44933 298th St. Irene, SD 57037

RE: Public Meeting for 5-Year Highway & Bridge Plan

Dear Terry Jensen,

Please be advised that we will be having a public meeting to discuss the 5-Year Highway and Bridge Improvement Plan. This will be held on Wednesday, September 15, 2021, at 10:00 am at the Yankton County Commissioner's Meeting Room.

This meeting is open to the public to encourage discussion in regards to our tentative plan.

If you have any questions, please contact the highway office.

Thank you,

Mike Sedlacek Yankton County Highway Superintendent



3302 W City Limits Road • Yankton, SD 57078 Ph: 605-260-4473 • Fax: 605-260-4492

September 2, 2021

Kevin Huber Mayfield Township 29286 444th Ave. Irene, SD 57037

RE: Public Meeting for 5-Year Highway & Bridge Plan

Dear Kevin Huber,

Please be advised that we will be having a public meeting to discuss the 5-Year Highway and Bridge Improvement Plan. This will be held on Wednesday, September 15, 2021, at 10:00 am at the Yankton County Commissioner's Meeting Room.

This meeting is open to the public to encourage discussion in regards to our tentative plan.

If you have any questions, please contact the highway office.

Thank you,

Mike Sedlacek Yankton County Highway Superintendent



3302 W City Limits Road • Yankton, SD 57078 Ph: 605-260-4473 • Fax: 605-260-4492

September 2, 2021

Dan Hacecky Mission Hill Township 30463 NE Jim River Rd Mission Hills, SD 57046

RE: Public Meeting for 5-Year Highway & Bridge Plan

Dear Dan Hacecky,

Please be advised that we will be having a public meeting to discuss the 5-Year Highway and Bridge Improvement Plan. This will be held on Wednesday, September 15, 2021, at 10:00 am at the Yankton County Commissioner's Meeting Room.

This meeting is open to the public to encourage discussion in regards to our tentative plan.

If you have any questions, please contact the highway office.

Thank you,

Mike Sedlacek Yankton County Highway Superintendent



3302 W City Limits Road • Yankton, SD 57078 Ph: 605-260-4473 • Fax: 605-260-4492

September 2, 2021

Scott Sorensen Turkey Valley Township 44855 293rd St. Irene, SD 57037

RE: Public Meeting for 5-Year Highway & Bridge Plan

Dear Scott Sorensen,

Please be advised that we will be having a public meeting to discuss the 5-Year Highway and Bridge Improvement Plan. This will be held on Wednesday, September 15, 2021, at 10:00 am at the Yankton County Commissioner's Meeting Room.

This meeting is open to the public to encourage discussion in regards to our tentative plan.

If you have any questions, please contact the highway office.

Thank you,

Mike Sedlacek Yankton County Highway Superintendent



3302 W City Limits Road • Yankton, SD 57078 Ph: 605-260-4473 • Fax: 605-260-4492

September 2, 2021

Daniel Schenkel Utica Township 30654 434th Ave Yankton, SD 57078

RE: Public Meeting for 5-Year Highway & Bridge Plan

Dear Daniel Schenkel,

Please be advised that we will be having a public meeting to discuss the 5-Year Highway and Bridge Improvement Plan. This will be held on Wednesday, September 15, 2021, at 10:00 am at the Yankton County Commissioner's Meeting Room.

This meeting is open to the public to encourage discussion in regards to our tentative plan.

If you have any questions, please contact the highway office.

Thank you,

Mike Sedlacek Yankton County Highway Superintendent



3302 W City Limits Road • Yankton, SD 57078 Ph: 605-260-4473 • Fax: 605-260-4492

September 2, 2021

Raymon Epp Volin Township 30849 448th Ave. Mission Hill, SD 57046

RE: Public Meeting for 5-Year Highway & Bridge Plan

Dear Raymon Epp,

Please be advised that we will be having a public meeting to discuss the 5-Year Highway and Bridge Improvement Plan. This will be held on Wednesday, September 15, 2021, at 10:00 am at the Yankton County Commissioner's Meeting Room.

This meeting is open to the public to encourage discussion in regards to our tentative plan.

If you have any questions, please contact the highway office.

Thank you,

Mike Sedlacek Yankton County Highway Superintendent



3302 W City Limits Road • Yankton, SD 57078 Ph: 605-260-4473 • Fax: 605-260-4492

September 2, 2021

Robert Habeck Walshtown Township 30157 444th Ave. Mission Hill, SD 57046

RE: Public Meeting for 5-Year Highway & Bridge Plan

Dear Robert Habeck,

Please be advised that we will be having a public meeting to discuss the 5-Year Highway and Bridge Improvement Plan. This will be held on Wednesday, September 15, 2021, at 10:00 am at the Yankton County Commissioner's Meeting Room.

This meeting is open to the public to encourage discussion in regards to our tentative plan.

If you have any questions, please contact the highway office.

Thank you,

Mike Sedlacek Yankton County Highway Superintendent

MEETING SIGN-IN SHEET	
Yankton County 5-Year Highway & Bridge Improvement Plan	Meeting Date: September 15, 2021
Start Time: 10am	

Name	Address	Phone	E-Mail
Betty Highland	30424 - 451st Que Valin	605-267-2595	
Betty Highland Jun Strak	Valin 43428 304 4 St Utica S.D.	605-665-4623	
Rick GoddRick		605-665-1353	•
Dan Klim: Sch	604 BurgospRD	605-661-1254	dan K (CO. Yank to Sd. US
Kevin Largen	403 Burkigh	605-665-7892	
Bethloilhebus	43426 305th St	605-641-4903	×
RAY EPP	30849 448 th AUE	661 7599	
BOB HABECK	30157 444th AVE	160 1979	
Cheri Loest	30193 43 Th Ave	653 0910	
Pour Kettering	4201 W11th IT	660 4303	dpketrikg @ gm&it. com
Bob Carp	30777 436 th Ave	(41-7300	
Rob Nielsen	308 Greenau: au Dr. #6		
	1		

5 – Year Plan Public Meeting For 2022-2026

September 15, 2021

10:00AM

Notes & Public Input

Road Improvement

- Mike, Yankton County Superintendent, started the meeting by saying Yankton County Highway Department does a 5-Year Plan each year so that Yankton County can apply for grant money.
- The first item discussed was the Revenue Table which shows the breakdown of the various sources of income for budgeting for the plan.
- Mike discussed the roads being worked on for each year. He used maps of Yankton County showing which category of work the roads were assigned for each year. The roads fell into three basic groups: Crack Seal, Asphalt Overlay, and Chip Seal. The order these categories needed to be followed was pointed out.
- A Project Plan for each year was also provided. The data on these sheets listed the specific areas on the roads being repaired. This information provides the county residents with information on planned upcoming work.
- There was a question on 294th Street as this road was ground up and the dust is bad. The person wanted to know what could be done and if the road would be hard surfaced again. Also there was a question on 304th as to whether this would become a hard surface road again.
- One person asked about the shoulders on the roads as they are needing attention from when larger equipment has to pull over onto the shoulder to allow traffic to pass.
- There was a question on micro surfacing and if it could be used. The cost and benefits of this type of road maintenance were compared to chip sealing.
- A Project Status List for roads showed where the county is on the chip seal, edge repair/patch and crack seal. It shows the number of completed projects and those in progress or cancelled.

Bridge Repair/Replacement

- Mike said the goal was to replace 1-2 bridges every year if possible.
- The use of steel structures was discussed in conjunction with the impact that weather, water and salt have on them.
- Mike said that using concrete bridges for hard surface roads and steel culverts on gravel roads is the plan. Also the use of hydraulic studies and 2 year inspections were mentioned as factors in determining bridge replacements
- Two bridges have already been replaced by using multiple culverts and rip rap per bridge.
- The Sufficiency Rating information on the Yankton County bridges showed which bridges had a sufficiency rating above 60. The list indicated the number of bridges with this higher rating is increasing. The goal is to continue to increase the number of bridges to this level or above.
- The Project Status List for Bridges showed the status on bridges replaced or to be replaced. This list showed which bridges could be eligible for grants.

ORDINANCE #21-ZN-06

AN ORDINANCE AMENDING THE YANKTON COUNTY ZONING ORDINANCE DEFINITIONS, ARTICLE 5, ARTICLE 10 AND ARTICLE 11 AND ALL AMENDMENTS THERETO, REGARDING REGULATION OF MEDICAL CANNABIS ESTABLISHMENTS IN YANKTON COUNTY IN ACCORDANCE WITH THE PROVISION OF CHAPTER 11-2, 1967 SDCL, AND AMENDMENTS THEREOF, AND FOR THE REPEAL OF ALL RESOLUTIONS AND ORDINANCES IN CONFLICT THEREWITH

BE IT ORDAINED BY THE COUNTY COMMISSION OF YANKTON COUNTY, SOUTH DAKOTA AS FOLLOWS:

The Definitions Section shall be amended to add the following definitions:

CANNABIS (or MARIJUANA): all parts of any plant of the genus cannabis, whether growing or not; the seeds thereof; and every compound, manufacture, salt, derivative, mixture, or preparation of such plant or its seeds. The term does not include fiber produced from the mature stalks of the plant, or oil or cake made from the seeds of the plant, or the resin when extracted from any part of the plant or cannabidiol in a drug product approved by the United States Food and Drug Administration. The term does not include the plant Cannabis sativa L. and any part of that plant, including the seeds thereof and all derivatives, extracts, cannabinoids, isomers, acids, salts, and salts of isomers, whether growing or not, with a delta-9 tetrahydrocannabinol concentration of not more than three-tenths of one percent on a dry weight basis.

<u>CANNABIS CULTIVATION FACILITY: a legally licensed entity that acquires, possesses, cultivates, delivers, transfers, transports, supplies, or sells cannabis and related supplies to a cannabis establishment.</u>

<u>CANNABIS DISPENSARY: a legally licensed entity that acquires, possesses, stores, delivers, transfers, transports, sells, supplies, or dispenses cannabis, cannabis products, paraphernalia, or related supplies and educational materials.</u>

<u>CANNABIS PRODUCT MANUFACTURING FACILITY: a legally licensed entity that acquires,</u> possesses, manufactures, delivers, transfers, transports, supplies, or sells cannabis products to a <u>cannabis dispensary</u>.

<u>CANNABIS TESTING FACILITY: a legally licensed entity legally authorized to analyze the safety</u> <u>and potency of cannabis.</u>

<u>CANNABIS ESTABLISHMENT: a cannabis cultivation facility, a cannabis testing facility, a cannabis product manufacturing facility, or a cannabis dispensary.</u>

<u>NON-LICENSED CANNABIS ESTABLISHMENT: an entity which would otherwise meet the</u> <u>definition of a cannabis establishment but which is not legally licensed.</u>

BE IT FURTHER ORDAINED THAT:

Article 10: Commercial District (C) shall be amended as follows:

Section 1003 Permitted Principal Uses and Structures shall be amended to include 27. Cannabis Cultivation Facility 28. Cannabis Dispensary 29. Cannabis Product Manufacturing Facility 30. Cannabis Testing Facility

BE IT FURTHER ORDAINED THAT:

Article 11: Lakeside Commercial District (LC) shall be amended as follows:

Section 1103 Permitted Principal Uses and Structures shall be amended to include 20. Cannabis Cultivation Facility 21. Cannabis Dispensary 22. Cannabis Product Manufacturing Facility 23. Cannabis Testing Facility

BE IT FURTHER ORDAINED THAT:

Article 5: Agricultural District (AG) shall be amended as follows:

Section 503 Permitted Principal Uses and Structures shall be amended to include 13. Cannabis Cultivation Facility 14. Cannabis Dispensary 15. Cannabis Product Manufacturing Facility 16. Cannabis Testing Facility

Saving Clause.

Should any section, clause, or provision of this ordinance be declared by the Courts to be invalid, the same shall not affect the validity of the ordinance as a whole or any part thereof, other than the part so declared to be invalid.

Effective Clause.

This ordinance shall be in full force and effect from and after its passage, approval and publication as required by law.

Adopted by majority vote of the Yankton County Board of Commissioners in regular session this

_____ day____, 2021.

Cheri Loest, Chairperson

Attest:

Patty Hojem County Auditor

First Reading:	
Second Reading:	
Adoption:	
Published:	